# California Adolescent Sexual Health Needs Index



2018



California Department of Public Health Maternal, Child and Adolescent Health Division Epidemiology, Surveillance and Federal Reporting Branch

February 2022

# **Table of Contents**

Introduction	.3
A Focus on Social Determinants of Health	.3
Localized Geographic Service Areas	.3
Rationale and Description of Indicators	.4
Calculation of CASHNI Scores	.6
Tables and Maps	.7
References and Technical Notes	30

#### **Primary Authors**

Mary Campa, PhD, Margaret Tufts, MPH, Marina J. Chabot, MSc

#### Acknowledgement

We offer special thanks to Denise Gilson at the California STD Control Branch for providing MSSA level gonorrhea and chlamydia data. We thank Anna Flynn, David Reynen, Merril Lavezzo, Fátima Castañeda and Lissa Pressfield for their content review. Stefanie Lee and Todd Kerrin provided help with the design of this report and the provision of related editorial and communications materials.

#### **Suggested Citation**

California Adolescent Sexual Needs Health Index (CASHNI), 2018. Sacramento: California Department of Public Health, Maternal, Child and Adolescent Health Program; 2022.

# Introduction

Everyone, including young people, deserves access to high-quality sexual and reproductive health information, health care and related support services. California has a long and successful history of providing such support to adolescents.<sup>1</sup> Over the past 20 years, these efforts have been reflected in steadily declining birth rates among California youth aged 15 – 19.<sup>2</sup> Despite these successes, the number of youths, families and communities impacted by early childbearing remains high. Moreover, ethnic and geographic inequities in adolescent sexual and reproductive health services access and outcomes persist in California. In recognition of these continued challenges across the state, the California Department of Public Health, Maternal, Child and Adolescent Health Division (CDPH/MCAH) within the Center for Family Health developed the California Adolescent Sexual Health Needs Index (CASHNI). This document includes information about the methods used to calculate and interpret CASHNI scores. This index allows CDPH/MCAH and others to provide a fair and just distribution of available resources for adolescent health programs to areas across the state with the greatest inequities in sexual and reproductive health services and outcomes.

# A Focus on Social Determinants of Health

Sexual health is defined by the World Health Organization as "a state of physical, emotional, mental and social well-being in relation to sexuality; it is not merely the absence of disease, dysfunction or infirmity."<sup>3</sup> Supporting sexual health in adolescents requires acknowledgement that sexuality is a normative part of development and that adolescents are active agents in their sexual and reproductive choices. Not all adolescents benefit from the same choices, however. Numerous social determinants of health limit individual choices, including systemic racial, ethnic and income inequities, as well as differences in healthcare and educational access and quality.<sup>4</sup> These inequities, and the related sexual and reproductive health outcomes, can have profound impacts on adolescents' health statuses throughout their life courses.

# **Localized Geographic Service Areas**

Public health recognizes that racist policies and practices have created segregated living environments with inequitable physical, social and economic opportunities that contribute to health disparities.<sup>5,6</sup> The county is a commonly used geographic unit for comparing these health outcomes.<sup>7</sup> In California, there is substantial variation within counties in the number and rate of adolescent births, as well as other data related to sexual and reproductive health that is not obvious when observing overall county rates. To address this within-county variation, CASHNI was developed at the Medical Service Study Area (MSSA) level. MSSAs are clusters of census tracts that do not cross county boundaries and were developed to identify priority areas of unmet need for health care coverage.<sup>8</sup> MSSAs are recognized by the U.S. Health Resources and

Services Administration, Bureau of Health Professions' Office of Shortage Designation as rational service areas for purposes of designating Health Professional Shortage Areas, Medically Underserved Areas and Medically Underserved Populations. There are currently 542 MSSAs in California which are revised, as needed, with community input following each decadal census. Thus, MSSAs are stable, locally meaningful sub-county geographic units that can be used for identifying program service areas.

# **Rationale and Description of Indicators**

CASHNI indicators were chosen from available California youth data<sup>9</sup> related to at least one of two broad CDPH/MCAH Title V adolescent health goals: (1) Improve adolescent sexual and reproductive health and wellness; and (2) Increase awareness of and access to youth-friendly services.<sup>10</sup> In total, eight indicators were selected for inclusion in CASHNI. For each of these indicators, a summary of the inclusion rationale is provided below (see technical notes for more information). Unless noted, all data are from 2018 (where 2018 is the "end year" of either a three-year or a five-year aggregated datapoint).

- <u>The average number of annual live births (NLB) to the birthing population aged 19</u> <u>years and younger<sup>11</sup></u> is an indicator of parenting youth and the minimum adolescent population in need of sexual and reproductive health services in an MSSA. Early childbearing, especially those births resulting from mistimed or unwanted pregnancies,<sup>12</sup> can be avoided through access to health services and high-quality programs that meet adolescents' needs and empower them to make informed decisions about their sexual and reproductive health.
- 2. <u>The adolescent birth rate (ABR)<sup>13</sup></u> is a commonly used indicator of adolescent sexual health and well-being. The ABR reflects the rate of adolescent births per 1,000 adolescent females across geographies with different population sizes. The ABR is included in CASHNI calculation because early childbearing has been linked with increased medical risks and emotional, social and financial costs to young parents and their children.<sup>14</sup>
- 3. <u>Suboptimal interpregnancy interval (subIPI)<sup>15</sup></u> describes births resulting from pregnancies conceived less than 18 months after previous live births. Repeat births such as these that occur within short time intervals increase the risk of negative health outcomes for the birthing individual and infant.<sup>16,17</sup> Parents who experience short interpregnancy intervals may require additional resources to reach adequate access to reproductive and other health care services, as well as academic and employment opportunities.<sup>18</sup>

- 4. <u>The gonorrhea and chlamydia (GIR-CT) incidence rate (2014-2016)<sup>19</sup> is an indicator of adolescent sexual health outcomes beyond pregnancy prevention. This indicator reflects the combined incidence of gonorrhea and chlamydia. Incidence of chlamydia is significantly higher than that of gonorrhea, especially among young people; racial and ethnic disparities in both persist.<sup>20</sup> The GIR-CT incidence rate reflects the need for preventive sexual and reproductive health services among youth.</u>
- 5. <u>The percentage of 10 24-year-olds living in areas of concentrated poverty (PYP)<sup>21</sup></u> reflects the severely limited resources and opportunities for young people living in areas of concentrated poverty. Consistent with the social determinants of health framework, this is an area-based indicator rather than an individual measure of income to capture systemic influences of income disparities.
- 6. <u>The percentage of 10 24-year-olds living in racially isolated areas (RIS)<sup>22</sup> is a measure of the inequality likely experienced by youth living in areas where high proportions of residents are members of racial and ethnic minority groups. Due to a history of systemic racism, racially isolated areas tend to have few neighborhood resources and opportunities for employment and education, leading to suboptimal population health outcomes.<sup>23,24</sup></u>
- 7. <u>The percentage of 18 24-year-olds without a high school diploma or equivalent</u> (<u>PWD</u>)<sup>25</sup> reflects community-level educational disparities. School attendance may increase the likelihood of receiving sexual health information and services through mandated education. In addition, high school graduation is associated with a range of positive life outcomes including better employment opportunities and, potentially, improved access to health care.<sup>26</sup>
- 8. <u>Rural and urban status (RUS)</u><sup>27</sup> reflects MSSA-level resources available for delivering sexual and reproductive health programming. Rural populations have reduced health care access compared to urban populations, a disparity that is well documented.<sup>28,29</sup> In addition, youth living in rural areas face additional challenges in accessing sexual and reproductive healthcare such as increased confidentiality concerns in small, close-knit communities, limited public transportation options and the need to travel long distances to pharmacies and health clinics.<sup>30</sup>

# **Calculation of CASHNI Scores**

# The MSSA level CASHNI Score is calculated as follows:

- a. The ABR, subIPI, GIR-CT, PYP, RIS, PWD are standardized to the normal distribution and summed to form an index of overall community measure of disparities.<sup>31</sup>
- b. Overall community disparity is ranked from 1 to 5 based on the distribution of sums, and rankings are multiplied by 3 for rural MSSAs.<sup>32</sup>
- c. Resulting values (range 1 15) are multiplied by the age-adjusted NLB.<sup>33</sup>

# What CASHNI Score Means

CASHNI scores range from 0 to 1943 across California's 542 MSSAs (see Table 1 for a list of CASHNI scores for each MSSA organized by county).<sup>34</sup> A higher score indicates a greater community need for adolescent sexual and reproductive health services.

# **Tables and Maps**

Table 1. List of California MSSAs and 2018 California Adolescent Sexual Health Needs Index 8
Figure 1. Map of 2018 CASHNI Scores Across California MSSAs 27
Figure 2. Map of 2018 CASHNI Scores Across California MSSAs – Central Valley Detail 28
Figure 3. Map of 2018 CASHNI Scores Across California MSSAs – Los Angeles County Area Detail

# Table 1. List of California MSSAs and 2018 California Adolescent Sexual Health Needs Index

Alameda		
MSSA ID	MSSA Name	CASHNI
2d	Fruitvale/Melrose/Oakland Airport	420
2h	Ashland/Brookfield Village/Castro Valley South/Elmhurst/Hayward Northeast/San Leandro North Central/San Lorenzo East	136
2c	Oakland West Central	81
2n	Hayward Central	78
2g	San Leandro West/San Lorenzo West/Hayward West	31
2m	Dimond/Montclair/Oakland East/Oakmore/Piedmont/ Piedmont Pines/Trestle Glen	27
2f	Castro Valley Central and North/Oak Knoll/San Leandro Northeast/Sheffield Village/Union City East	21
2j	Centerville/Fremont West/Irvington/Newark East Central	17
2a	Berkeley South and West/Emeryville/Oakland Northwest	15
2e	Alameda/Jack London Square/Oakland Inner Harbor	15
1.2	Altamont/Livermore East/Midway/Mountain House/Scotts Corner	10

MSSA ID	MSSA Name	CASHNI
2i	Fremont South/Mission San Jose/Newark South/Warm Springs	6
21	Fremont East/Niles/Union City Central	6
1.1	Livermore Central and West/Spring Town	*
2k	Dublin/Pleasanton/Santa Rita/Sunol	*
2b	Albany/Berkeley East and North/Claremont/Cragmont /Forest Park/Rockridge/ Temescal/ Thousand Oaks	*

# Alpine

MSSA ID	MSSA Name	CASHNI
	Alpine Village/Bear	
3	Valley/Kirkwood/Markleevill	*
	e/Mesa Valley/Woodfords	

# Amador

MSSA ID	MSSA Name	CASHNI
4	Ione/Jackson/Pine Grove/Sutter Creek	36
5	Plymouth	*
6	Pioneer	*

# Butte

MSSA ID	MSSA Name	CASHNI
10	Oroville/Palermo/Thermalito	311
9	Biggs/East Biggs/Gridley	72
7.1	Chapmantown/Chico	61
8	Magalia/Paradise/Stirling City	30
7.2	Capay/Lake/Nord	6
7.4	Durham	*
11	Berry Creek/Brownsville/Concow/ Feather Falls/Forbestown	*
7.3	Butte Meadows/Cohasset/ Forest Ranch	*

# Calaveras

MSSA ID	MSSA Name	CASHNI
	Angels Camp/Arnold/	
	Copperopolis/Mountain	
12	Ranch/Murphys/	56
	San Andreas/Valley Springs/	
	West Point	

# Colusa

MSSA ID	MSSA Name	CASHNI
15	Colusa	39
16.1	Williams	32
16.3	Arbuckle/Grimes	*
16.2	Loduga/Maxwell/Princeton/ Stonyford	*

# Contra Costa

MSSA ID	MSSA Name	CASHNI
18f	Richmond Central/	336
101	San Pablo Central	550
	Antioch North and	
18d	West/Nichols/Pittsburg	236
100	Central and East/West	230
	Pittsburg	
18e	Brentwood Central and	68
	West/Oakley	
	Concord West/Martinez	
18b	East/Martinez Waterfront/	47
	Pacheco/Pleasant Hill East	
18c	Avon/Clyde/Concord	31
100	Central/Pittsburg Southwest	51
17	Brentwood East/Byron/	24
17	Discovery Bay/Knightsen	27
	El Cerrito/El Sobrante/	
18g	Kensington/Richmond	13
108	North/Richmond Southeast/	
	Wildcat Canyon	
	Crockett/Hercules/Martinez	
18a	West/Pinole/Port Costa/	10
	Richmond Northeast/Rodeo	
18h	Alamo/Danville/Diablo/	*
1011	San Ramon	
	Clayton/Concord South/	
18j	Walnut Creek Central and	*
	East	
	Lafayette/Martinez South/	
18i	Moraga/Orinda/Pleasant	
	Hill/Rheem Valley/Rossmoor	*
	Leisure World/Walnut Creek	
	Southwest	

# **Del Norte**

MSSA ID	MSSA Name	CASHNI
19	Crescent City/Gasquet/	164
19	Klamath/Smith River	104

# El Dorado

MSSA ID	MSSA Name	CASHNI
24	South Lake Tahoe	39
	Cool/Diamond	
23.3	Springs/Latrobe/Pilot	34
	Hill/Placerville	
23.2	Camino/Pollock Pines	32
	Garden Valley/Georgetown/	
22	Greenwood/Kelsey/	*
	Volcanoville	
23.1	Cameron Park/El Dorado	*
23.1	Hills/Shingle Springs	

## Fresno

MSSA ID	MSSA Name	CASHNI
	Bowles/Caruthers/Easton/	
30	Kingsburg/Lanare/Laton/	1062
	Raisin City/Riverdale/Selma	
	Orange Cove/Parlier/	
32	Reedley/Squaw Valley/Tivy	634
	Valley/Wonder Valley	
35d	Fresno East Central	598
35e	Fresno South and West	591
25	Firebaugh/Mendota	548
35c	Fresno West Central	545
	Auberry/Calwa/Centerville/	
31	Clovis East/Del Rey/Fowler/	420
	Friant/Sanger/Shaver Lake	
20	Biola/Herndon/Highway	242
29	City/Kerman	242
35b	Clovis West/Fresno East	177
27	Coalinga	152
35f	Fresno North Central	144

MSSA ID	MSSA Name	CASHNI
28	Huron	123
26	Cantua Creek/San Joaquin/ Tranquility	72
35a	Fresno Northwest	24

#### Glenn

MSSA ID	MSSA Name	CASHNI
36.1	Orland	89
36.2	Hamilton City	21
37	Artois/Elk Creek/Glenn/Grindstone	9
	Indian Rancheria/Willows	5

## Humboldt

MSSA ID	MSSA Name	CASHNI
39	Arcata/Eureka	106
42	Ferndale/Fortuna/Rio Dell/ Scotia	55
40	Bluelake/McKinleyville/Orick/ Trinidad	40
44	Garberville/Redway	*
38	Hoopa/Willow Creek	*

# Imperial

MSSA ID	MSSA Name	CASHNI
49	Calexico/Ocotillo	745
48	El Centro/Heber/Holtville/ Imperial/Seeley	732
50	Brawley/Westmorland	316
47	Bombay Beach/Calipatria/ Desert Shores/Niland/Salton City/Salton Sea Beach	95
46	Bard/Winterhaven	8

#### Inyo MSSA ID MSSA Name CASHNI Bishop/Bishop Paiute Tribe/ Mustang Mesa/Round Valley/ 53 33 West Bishop/Wilkerson Alabama Hills/Cartago/ Darwin/Keeler/Lone Pine/Lone Pine Paiute \* 55 Shoshone Tribe/ Olancha/Pearsonville Aberdeen/Big Pine/Big Pine Reservation/ \* 54 Fort Independence Indian/ Independence

#### Kern

MSSA ID	MSSA Name	CASHNI
66b	Bakersfield East/Lakeview/	1144
000	La Loma	1144
61	Arvin/Lamont/Weed Patch	1038
58.2	Lost Hills/Wasco	553
66a	Bakersfield Northeast/Oildale	386
60	Delano/McFarland	372
	BlackwellÆs Corners/	
57.2	Ford City/Maricopa/	338
	McKittrick/Taft	
	Boron/California City/	
65	Desert Lake/Mojave/North	314
	Edwards/Rosamond	
66c	Bakersfield Southwest	303
58.1	Shafter	260
62	Bear Valley Springs/Keene/	116
02	Stallion Springs/Tehachapi	110
64	Inyokern/Ridgecrest	106
661	Bakersfield Northwest/	CE.
66d	Rosedale	65

MSSA ID	MSSA Name	CASHNI
63	Alta Sierra/Bodfish/ Glennville/Kernville/ Lake Isabella/Weldon/ Wofford Heights	31
59	Buttonwillow	27
57.1	Fort Tejon/Frazier Park/ Lebec/ Pine Mountain	6

### Kings

MSSA ID	MSSA Name	CASHNI
68	Corcoran/Kettleman City/ Stratford	340
69	Armona/Hanford/Lemoore	239
67	Avenal	228

# Lake

MSSA ID	MSSA Name	CASHNI
71.1	Clearlake/Clearlake Oaks	268
70.2	Lucerne/Nice/Upper Lake	54
70.1	Kelseyville/Lakeport	53
71.2	Lower Lake	8
71.3	Cobb/Hidden Valley/ Middletown	*

#### Lassen

MSSA ID	MSSA Name	CASHNI
72	Susanville	102
74	Doyle	*
75	Westwood	*
73	Bieber/Madeline/Nubieber	*

# Los Angeles MSSA ID MSS

MSSA ID	MSSA Name	CASHNI
78.2fff	Firestone/Florence South/	788
70.2111	Watts	700
78.2ggg	South Central Northeast	626
77.1c	Lancaster Central/	616
//.10	Palmdale North Central	010
78.2000	Paramount	568
78.2000	North/Willowbrook	508
78.2mmm	Downtown Southeast/	491
70.21111111	Florence North	491
78.2s	South Central Southwest	488
78.2h	Boyle Heights Central/	455
70.211	City Terrace West	455
78.2ss	Pomona East and South	454
78.2bbb	Compton East	444
78.2jjj	Long Beach West Central	400
78.2b	Pico-Union	370
78.2p	Long Beach Port/	364
70.2µ	San Pedro East/Wilmington	504
78.2d	City Terrace East/	358
76.20	East Los Angeles	220
78.2uuu	Athens/Gardena Northeast/	347
78.2000	Harbor Gateway North	547
78.200	El Monte/Five Points	343
	Arleta/Pacoima West/	
78.2ll	Panorama City/	333
	San Fernando West	
	Bell Northeast/	
78.2c	Bell Gardens/Commerce/	315
78.20	Maywood/	515
	Montebello South	
77.1a	Palmdale Central	299
78.2ddd	Bell Southwest/Cudahy/	287
70.2000	Vernon	201

MSSA ID	MSSA Name	CASHNI
	Huntington Park/	
78.2ccc	South Gate West/	275
	Walnut Park	
	Crenshaw/Culver City	
78.2nnn	East/Mid-City South/	257
	West Adams	
78.2ppp	Pacoima East/	250
	Sun Valley West	
78.21	Exposition Park/	237
	Leimert Park	
	Boyle Heights	
78.2ffff	Northwest/Chinatown/	231
	Downtown Northwest/	
	Little Tokyo/Westlake	
78.2iii	North Long Beach	204
	El Sereno North/	
78.2i	Highland Park/Montecito	199
	Heights/Monterey Hills	100
78.2r	Inglewood East/Lennox	190
78.2cc	Van Nuys Central	181
	Downey Southwest/	
78.2sss	Lynwood North Central/	181
	South Gate East	
	Country Club	
78.2e	Park/Koreatown/ Mid-	177
77 0	City East	474
77.2	Lake Los Angeles	171
78.2ууу	Bassett/Industry West/	170
70.21	La Puente	100
78.2k	South Central Northwest	169
78.2m	Bellflower/	145
	Paramount South	
78.2hhhh	Canoga Park Northeast/	144
70.2	Winnetka	1.40
78.2zzz	Baldwin Park/Irwindale	140

MSSA ID	MSSA Name	CASHNI
	Desert View Highlands/	
77.1b	Lancaster West/	136
//.10	Palmdale Northwest/	130
	Quartz Hill	
	Angeles National Forest	
78.2gg	West/Kagel Canyon/Lake	132
70.2gg	View Terrace/San Fernando	152
	East/Sylmar	
78.2zz	Northridge South/	132
70.222	Reseda North	152
78.2kk	North Hills/	131
70.ZKK	Northridge North	121
78.2www	Valinda/West Covina	122
78.2bbbb	Gardena West/Hawthorne	118
78.2jjjj	Norwalk/Studebaker	109
78.2ww	Pico Rivera/	107
70.2WW	Santa Fe Springs Northwest	107
78.2bb	North Hollywood Central	106
70.200	and North	100
78.2v	Carson/Compton West/	103
70.20	Rancho Dominguez	105
78.2111	Bixby Knolls/	82
70.2111	Long Beach Central	02
78.2hhh	Altadena West/	79
70.211111	Pasadena Northwest	75
78.2g	Hollywood South Central/	77
70.28	Inner Sunset	//
	Harbor Gateway	
78.2aaaa	South/Lomita/	75
	Torrance East Central	
76.1b	Newhall/Santa Clarita	74
10.10	East/Valencia	/4
78.2qq	Asuza/Charter Oak/Covina	74
	Juniper Hills/Littlerock/	
77.3	Longview/Pearblossom/	72
	Valyermo	

MSSA ID	MSSA Name	CASHNI
78.2vv	Los Nietos/	62
70.200	Santa Fe Springs Northeast	02
	Del Aire/Inglewood West/	
78.2q	Los Angeles International	58
	Airport	
	Rosemead/San Gabriel	
78.2qqq	South/South El Monte	58
	West/Temple City West	
78.2eee	Downey Northeast	54
78.2n	Cerritos/Hawaiian Gardens	53
78.2uu	La Habra Heights/Whittier	52
	Gardena Southeast/Harbor	
	Gateway Central/Lawndale	
78.2iiii	South/Moneta/Redondo	36
	Beach North/Torrance	
	North	
78.2ff	Glassell Park/Glendale	22
78.211	Southeast/Silverlake North	33
	Altadena East/Angeles	
	National Forest East/Azusa	
78.2gggg	North/Duarte	30
	North/Glendora/Pasadena	
	East	
70 200	Hacienda Heights/Industry	30
78.2pp	Central	50
	Elizabeth Lake/Gorman/	
77.5	Green Valley/Lake Hughes/	27
	Leona Valley/Neenach	
70 2-	Mar Vista/Ocean Park/	24
78.2z	Santa Monica South/Venice	24
78.2x	Hancock Park/	20
10.28	Mid-City West/Park La Brea	20
	Arcadia Central and	
78.2xxx	Northeast/Bradbury/	19
	Monrovia/Sierra Madre	
L		.ii

MSSA ID	MSSA Name	CASHNI
	Claremont/ La Verne/	
78.2tt	Pomona Northwest/	18
	San Dimas	
78.2eeee	Alhambra/El Sereno	16
70.2000	South/San Gabriel Central	10
	Montebello North/	
78.2nn	Monterey Park/	16
	South San Gabriel	
	Belmont Shore/	
78.2kkk	Long Beach East/	14
10.2888	Long Beach Shoreline/	14
	Los Altos/Naples	
78.2ii	Reseda South/	13
70.211	Van Nuys Southwest	12
78.2rrr	La Mirada/	13
70.2111	Santa Fe Springs South	12
78.2cccc	Chatsworth	12
78.2dd	Burbank South/Eagle	12
70.200	Rock/Glendale Northwest	12
76.2	Castaic/Val Verde	11
	Atwater Village/Glendale	
78.2ee	Central/Glendale	10
	Southwest/Griffith Park	
	Miraleste/Palo Verdes	
	Estates/Portuguese Bend/	
78.20	Rancho Palos Verdes/	10
	Rolling Hills/	
	San Pedro West	
76.1a	Canyon Country/	9
70.1d	Santa Clarita West/Saugus	9
78.2dddd	Arcadia Southeast/	9
78.20000	San Gabriel North	5
78.2ttt	Burbank North/North	8
70.2111	Hollywood South	υ
78.2a	Echo Park/Hollywood North	7
10.20	Central/Silverlake South	/

Baldwin Hills/Culver City South/Fox Hills/ Ladera Heights/ Marina del Rey/View Park/Windsor Hills678.2jiGlendale Northeast/ La Canada-Flintridge/ La Crescenta/Montrose/Su nland/Tujunga/Verdugo City678.2rrDiamond Bar/Industry East/Phillips Ranch/Pomona West/Walnut678.2rfHollywood Hills/Hollywood West/Walnut678.2ffGranada Hills/Mission Hills/ Porter Ranch878.2hhGranada Hills/Mission Hills/ Porter Ranch878.2hhSherman Oaks/Studio City/ Valley Village878.2jiSherman Oaks/Studio City/ Valley Village878.2hhSherman Oaks/Studio City/ Valley Village878.2hhSherman Oaks/Studio City/ Valley Village878.2jiSherman Oaks/Studio City/ Valley Village878.2thCulver City North/Palms Beach/Redondo Beach North878.2yCulver City North/Palms878.2yCulver City North/Palms878.2yEncino/Tarzana/Warner Encino/Tarzana/Warner8	MSSA ID	MSSA Name	CASHNI
78.2jLadera Heights/ Marina del Rey/View Park/Windsor Hills678.2irGlendale Northeast/ La Canada-Flintridge/ La Crescenta/Montrose/Su nland/Tujunga/Verdugo City678.2rrDiamond Bar/Industry East/Phillips Ranch/Pomona West/Walnut678.2vvvGranada Hills/Hollywood West/Mount Olympus/ West Hollywood678.2hhGranada Hills/Mission Hills/ Porter Ranch*78.2hhGranada Hills/Mission Hills/ Porter Ranch*78.2jiSherman Oaks/Studio City/ Valley Village*78.2jiSherman Oaks/Studio City/ Valley Village*78.2hhPasadena South/San Marino/South Pasadena*78.2jiCulver City North/Palms*78.2thCulver City North/Palms*78.2thEast/Redondo Beach North*78.2yCulver City North/Palms*78.2yEncino/Tarzana/Warner*		Baldwin Hills/Culver City	
Marina del Rey/View Park/Windsor HillsImage: Second Secon		South/Fox Hills/	
Park/Windsor HillsIGlendale Northeast/ La Canada-Flintridge/ La Crescenta/Montrose/Su nland/Tujunga/Verdugo City678.2rrDiamond Bar/Industry East/Phillips Ranch/Pomona West/Walnut678.2vvvDiamond Bar/Industry East/Phillips Ranch/Pomona West/Wolnut678.2fHollywood Hills/Hollywood West/Mount Olympus/ West Hollywood*78.2hhGranada Hills/Mission Hills/ Porter Ranch*78.2thGranada Hills/Mission Hills/ Vest Hollywood*78.2thSherman Oaks/Studio City/ Valley Village*78.2jjSherman Oaks/Studio City/ Valley Village*78.2thSherman Oaks/Studio City/ Valley Village*78.2thSherman Oaks/Studio City/ Valley Village*78.2thCulver City North/Palms Beach/Redondo Beach North*78.2yCulver City North/Palms*78.2yCulver City North/Palms*78.1Avalon*78.2vvEncino/Tarzana/Warner*	78.2j	Ladera Heights/	6
Glendale Northeast/ La Canada-Flintridge/ La Crescenta/Montrose/Su nland/Tujunga/Verdugo City678.2rrDiamond Bar/Industry East/Phillips Ranch/Pomona West/Walnut678.2vvvDiamond Bar/Industry East/Phillips Ranch/Pomona West/Walnut678.2fHollywood Hills/Hollywood West/Mount Olympus/ West Hollywood678.2hhGranada Hills/Mission Hills/ Porter Ranch*78.2hhGranada Hills/Mission Hills/ North Ranch*78.2jiSherman Oaks/Studio City/ Valley Village*78.2jiSherman Oaks/Studio City/ Valley Village*78.2hhSherman Oaks/Studio City/ Valley Village*78.2mmPasadena South/San Marino/South Pasadena*78.2tCulver City North/Palms*78.2yCulver City North/Palms*78.2yCulver City North/Palms*78.1Avalon*78.2vvEncino/Tarzana/Warner*		Marina del Rey/View	
Ia Canada-Flintridge/ La Crescenta/Montrose/Su nland/Tujunga/Verdugo City678.2rrDiamond Bar/Industry East/Phillips Ranch/Pomona West/Walnut678.2vvvDiamond Bar/Industry East/Phillips Ranch/Pomona West/Walnut678.2fHollywood Hills/Hollywood West/Mount Olympus/ West Hollywood*78.2hhGranada Hills/Mission Hills/ Porter Ranch*78.2hhGranada Hills/Mission Hills/ Porter Ranch*78.2hhSherman Oaks/Studio City/ Valley Village*78.2jiSherman Oaks/Studio City/ Valley Village*78.2hhPasadena South/San Marino/South Pasadena*78.2hhPasadena South/San Marino/South Pasadena*78.2thHermosa Beach/Lawndale North/Manhattan Beach/Redondo Beach North*78.2yCulver City North/Palms*78.1Avalon*		Park/Windsor Hills	
78.2rrLa Crescenta/Montrose/Su nland/Tujunga/Verdugo City678.2rvvDiamond Bar/Industry East/Phillips Ranch/Pomona West/Walnut678.2vvvHollywood Hills/Hollywood West/Mount Olympus/ West Hollywood678.2fGranada Hills/Mission Hills/ Porter Ranch*78.2hhGranada Hills/Mission Hills/ Porter Ranch*78.2hhSherman Oaks/Studio City/ Vestlake*78.2jjSherman Oaks/Studio City/ Valley Village*78.2hhPasadena South/San Marino/South Pasadena*78.2thPasadena South/San Marino/South Pasadena*78.2thCulver City North/Palms*78.2thCulver City North/Palms*78.2vvEncino/Tarzana/Warner*		Glendale Northeast/	
nland/Tujunga/Verdugo Cityland/Tujunga/Verdugo CityDiamond Bar/Industry East/Phillips Ranch/Pomona West/Walnuta78.2vvvHollywood Hills/Hollywood West/Mount Olympus/ West Hollywooda78.2fGranada Hills/Mission Hills/ Porter Rancha78.2hhGranada Hills/Mission Hills/ Porter Rancha78.2xxAgoura Hills/Calabasas/ Porter Rancha78.2jjSherman Oaks/Studio City/ Valley Villagea78.2jjSherman Oaks/Studio City/ Valley Villagea78.2mmPasadena South/San Marino/South Pasadenaa78.2thHermosa Beach/Lawndale North/Manhattan Beach/Redondo Beach Northa78.2yCulver City North/Palmsa78.1Avalona78.2vvEncino/Tarzana/Warnera		La Canada-Flintridge/	
CityCityDiamond Bar/Industry East/Phillips Ranch/Pomona West/Walnut678.2vvvHollywood Hills/Hollywood West/Mount Olympus/ West Hollywood*78.2fGranada Hills/Mission Hills/ Porter Ranch*78.2hhGranada Hills/Mission Hills/ Porter Ranch*78.2thSherman Oaks/Studio City/ Valley Village*78.2jjSherman Oaks/Studio City/ Valley Village*78.2thPasadena South/San Marino/South Pasadena*78.2thHermosa Beach/Lawndale North/Manhattan Beach/Redondo Beach North*78.2yCulver City North/Palms*78.2yCulver City North/Palms*78.1Avalon*78.2vvEncino/Tarzana/Warner*	78.2rr	La Crescenta/Montrose/Su	6
78.2vvvDiamond Bar/Industry East/Phillips Ranch/Pomona West/Walnut678.2fHollywood Hills/Hollywood West/Mount Olympus/ West Hollywood*78.2hhGranada Hills/Mission Hills/ Porter Ranch*78.2hhGranada Hills/Mission Hills/ Porter Ranch*78.2hhSherman Oaks/Studio City/ Valley Village*78.2jjSherman Oaks/Studio City/ Valley Village*78.2hmPasadena South/San Marino/South Pasadena*78.2thHermosa Beach/Lawndale North/Manhattan Beach/Redondo Beach North*78.2yCulver City North/Palms*78.2yCulver City North/Palms*78.1Avalon*		nland/Tujunga/Verdugo	
78.2vvvEast/Phillips Ranch/Pomona West/Walnut678.2fHollywood Hills/Hollywood West Hollywood*78.2fGranada Hills/Mission Hills/ Porter Ranch*78.2hhGranada Hills/Mission Hills/ Porter Ranch*78.2xxAgoura Hills/Calabasas/ Yestlake*78.2jjSherman Oaks/Studio City/ Valley Village*78.2nmPasadena South/San Marino/South Pasadena*78.2thHermosa Beach/Lawndale North/Manhattan Beach/Redondo Beach North*78.2yCulver City North/Palms*78.2yCulver City North/Palms*78.1Avalon*78.2vvEncino/Tarzana/Warner*		City	
78.2vvvRanch/Pomona West/Walnut678.2fHollywood Hills/Hollywood78.2fWest/Mount Olympus/ West Hollywood78.2hhGranada Hills/Mission Hills/ Porter Ranch78.2hhAgoura Hills/Calabasas/ Porter Ranch78.2xxHidden Hills/West Hills/ Westlake78.2jjSherman Oaks/Studio City/ Valley Village78.2mmPasadena South/San Marino/South Pasadena78.2tHermosa Beach/Lawndale North/Manhattan Beach/Redondo Beach North78.2yCulver City North/Palms78.1Avalon78.2Encino/Tarzana/Warner78.2vvEncino/Tarzana/Warner		Diamond Bar/Industry	
Ranch/Pomona West/WalnutAnnoh Pomona West/Walnut78.2fHollywood Hills/Hollywood West/Mount Olympus/ West Hollywood*78.2hhGranada Hills/Mission Hills/ Porter Ranch*78.2hhGranada Hills/Mission Hills/ Porter Ranch*78.2xxAgoura Hills/Calabasas/ Hidden Hills/West Hills/ Westlake*78.2jjSherman Oaks/Studio City/ Valley Village*78.2jjSherman Oaks/Studio City/ Valley Village*78.2mmPasadena South/San Marino/South Pasadena*78.2tHermosa Beach/Lawndale North/Manhattan Beach/Redondo Beach North*78.2yCulver City North/Palms*78.1Avalon*78.2Encino/Tarzana/Warner*	70 3.000	East/Phillips	6
Hollywood Hills/Hollywood78.2fHollywood Hills/Hollywood78.2hhGranada Hills/Mission Hills/ Porter Ranch78.2hhAgoura Hills/Calabasas/ Porter Ranch78.2xxAgoura Hills/Calabasas/ Hidden Hills/West Hills/ Westlake78.2jjSherman Oaks/Studio City/ Valley Village78.2jjSherman Oaks/Studio City/ Valley Village78.2mmPasadena South/San Marino/South Pasadena78.2mmHermosa Beach/Lawndale North/Manhattan Beach/Redondo Beach North78.2yCulver City North/Palms78.1Avalon78.2wEncino/Tarzana/Warner78.2wEncino/Tarzana/Warner	70.2000	Ranch/Pomona	0
78.2fWest/Mount Olympus/ West Hollywood*78.2hhGranada Hills/Mission Hills/ Porter Ranch*78.2hhAgoura Hills/Calabasas/ Hidden Hills/West Hills/ Westlake*78.2xxSherman Oaks/Studio City/ Valley Village*78.2jjSherman Oaks/Studio City/ Valley Village*78.2mmPasadena South/San Marino/South Pasadena*78.2thHermosa Beach/Lawndale North/Manhattan Beach/Redondo Beach North*78.2yCulver City North/Palms*78.1Avalon*78.2wEncino/Tarzana/Warner*		West/Walnut	
West HollywoodImage: Constant of the state of		Hollywood Hills/Hollywood	
78.2hhGranada Hills/Mission Hills/ Porter Ranch*78.2hhAgoura Hills/Calabasas/ Hidden Hills/West Hills/ Westlake*78.2jjSherman Oaks/Studio City/ Valley Village*78.2jjSherman Oaks/Studio City/ Valley Village*78.2mmPasadena South/San Marino/South Pasadena*78.2thHermosa Beach/Lawndale North/Manhattan Beach/Redondo Beach North*78.2yCulver City North/Palms*78.1uAxalon*78.2vyEncino/Tarzana/Warner*	78.2f	West/Mount Olympus/	*
78.2nnPorter Ranch*Agoura Hills/Calabasas/Agoura Hills/Calabasas/*78.2xxHidden Hills/West Hills/ Westlake*78.2jjSherman Oaks/Studio City/ Valley Village*78.2jjPasadena South/San Marino/South Pasadena*78.2mmPasadena South/San Marino/South Pasadena*78.2tHermosa Beach/Lawndale North/Manhattan Beach/Redondo Beach North*78.2yCulver City North/Palms*77.4Acton/Ravenna*78.1Avalon*78.2vvEncino/Tarzana/Warner*		West Hollywood	
Porter RanchAgoura Hills/Calabasas/Agoura Hills/Calabasas/78.2xxHidden Hills/West Hills/ Westlake78.2jjSherman Oaks/Studio City/ Valley Village78.2mmPasadena South/San Marino/South Pasadena78.2mmHermosa Beach/Lawndale North/Manhattan Beach/Redondo Beach North78.2yCulver City North/Palms77.4Acton/Ravenna78.1Avalon*78.2wEncino/Tarzana/Warner*	70 Jhh	Granada Hills/Mission Hills/	*
78.2xxHidden Hills/West Hills/ Westlake*78.2jjSherman Oaks/Studio City/ Valley Village*78.2jjPasadena South/San Marino/South Pasadena*78.2mmPasadena South/San Marino/South Pasadena*78.2tHermosa Beach/Lawndale North/Manhattan Beach/Redondo Beach North*78.2yCulver City North/Palms*77.4Acton/Ravenna*78.1Avalon*78.2vvEncino/Tarzana/Warner*	78.200	Porter Ranch	
Westlake78.2jjSherman Oaks/Studio City/ Valley Village*78.2jjPasadena South/San Marino/South Pasadena*78.2mmPasadena South/San Marino/South Pasadena*78.2tHermosa Beach/Lawndale North/Manhattan Beach/Redondo Beach North*78.2yCulver City North/Palms*77.4Acton/Ravenna*78.1Avalon*78.2vvEncino/Tarzana/Warner*		Agoura Hills/Calabasas/	
78.2jjSherman Oaks/Studio City/ Valley Village*78.2jjPasadena South/San Marino/South Pasadena*78.2mmPasadena South/San Marino/South Pasadena*78.2tHermosa Beach/Lawndale North/Manhattan Beach/Redondo Beach North*78.2yCulver City North/Palms*77.4Acton/Ravenna*78.1Avalon*78.2wEncino/Tarzana/Warner*	78.2xx	Hidden Hills/West Hills/	*
78.2jjValley Village*78.2mmPasadena South/San Marino/South Pasadena*78.2mmHermosa Beach/Lawndale North/Manhattan Beach/Redondo Beach North*78.2tCulver City North/Palms*78.2yCulver City North/Palms*77.4Acton/Ravenna*78.1Avalon*78.2vvEncino/Tarzana/Warner*		Westlake	
78.2JJValley Village78.2mmPasadena South/San Marino/South Pasadena*78.2mmHermosa Beach/Lawndale North/Manhattan Beach/Redondo Beach North*78.2tCulver City North/Palms*78.2yCulver City North/Palms*77.4Acton/Ravenna*78.1Avalon*78.2vvEncino/Tarzana/Warner*	20 2::	Sherman Oaks/Studio City/	*
78.2mmMarino/South Pasadena*Marino/South Pasadena*PasadenaHermosa Beach/Lawndale North/Manhattan Beach/Redondo Beach North*78.2yCulver City North/Palms*78.2yCulver City North/Palms*77.4Acton/Ravenna*78.1Avalon*78.2vvEncino/Tarzana/Warner*	78.2JJ	Valley Village	
78.211111Marino/South PasadenaMarino/South PasadenaHermosa Beach/Lawndale North/Manhattan Beach/Redondo Beach North78.2yCulver City North/Palms78.2yCulver City North/Palms77.4Acton/Ravenna78.1Avalon78.2vvEncino/Tarzana/Warner*	70.0mm	Pasadena South/San	*
78.2tNorth/Manhattan Beach/Redondo Beach North*78.2yCulver City North/Palms*77.4Acton/Ravenna*78.1Avalon*78.2vvEncino/Tarzana/Warner*	70.211111	Marino/South Pasadena	
78.2tBeach/Redondo Beach North*78.2yCulver City North/Palms*77.4Acton/Ravenna*78.1Avalon*78.2vvEncino/Tarzana/Warner*		Hermosa Beach/Lawndale	
78.21Beach/Redondo Beach North78.2yCulver City North/Palms77.4Acton/Ravenna78.1Avalon78.2vvEncino/Tarzana/Warner*	70.2+	North/Manhattan	*
78.2yCulver City North/Palms*77.4Acton/Ravenna*78.1Avalon*78.2vvEncino/Tarzana/Warner*	78.21	Beach/Redondo Beach	
77.4Acton/Ravenna*78.1Avalon*78.2vvEncino/Tarzana/Warner*		North	
78.1Avalon*78.2vvEncino/Tarzana/Warner*	78.2y	Culver City North/Palms	*
78.2vv Encino/Tarzana/Warner *	77.4	Acton/Ravenna	*
78.2vv *	78.1	Avalon	*
	70 3.5	Encino/Tarzana/Warner	*
Center/Woodland Hills	/ð.2yy	Center/Woodland Hills	

MSSA ID	MSSA Name	CASHNI
78.2kkkk	Santa Monica Central/	*
70.2888	Sawtelle/West Los Angeles	
	Redondo Beach Central and	
78.2u	South/Torrance West	*
	Central	
	Century City/Cheviot	
78.2w	Hills/Rancho Park/West Los	*
	Angeles/Westwood	
	Bel Air/Beverly Glen/	
78.2aa	Beverly Hills/Brentwood/	
	Malibu/Pacific Palisades/	0
	Santa Monica	
	Northwest/Topanga	

# Madera

MSSA ID	MSSA Name	CASHNI
80	Madera	1630
79.2	Chowchilla	104
79.1	Oakhurst/Yosemite Lakes	32

# Marin

MSSA ID	MSSA Name	CASHNI
	Bel Marin Keys/	
83b	Black Point/Ignacio/Novato/	57
000	San Rafael East/	57
	Santa Venetia	
	Angel Island/Belvedere/	
82	Marin City/Sausalito/	*
	Strawberry Manor/Tiburon	
	Corte Madera/Fairfax/	
	Kentfield/Larkspur/Marinwo	
83a	od/Mill Valley/Ross/	*
	San Anselmo/San Rafael	
	West/Terra Linda	
81	Bolinas/Dillon Beach/	
	Inverness/Point Reyes	0
	Station/Stinson Beach/	0
	Tomales	

# Mariposa

MSSA ID	MSSA Name	CASHNI
85	Bootjack/CatheyÆs	39
	Valley/Coulterville/Don	
	Pedro/El Portal/Fish	
	Camp/Mariposa	
86	Yosemite Valley	0

# Mendocino

MSSA ID	MSSA Name	CASHNI
93.1	Ukiah	152
91	Brooktrails/Pine	60
91	Mountain/Willits	00
92	Covelo/Dos Rios	24
90	Laytonville/Leggett/Piercy	14
93.4	Talmage	11
89	Fort Bragg/Westport	10
93.5	Hopland	6
93.2	Redwood Valley	*
87.1	Boonville/Navarro/Philo/	*
07.1	Yorkville	
87.2	Elk/Little River/Mendocino	*
88	Anchor Bay/Gualala/	*
	Manchester/Point Arena	
93.3	Potter Valley	*

# Merced

MSSA ID	MSSA Name	CASHNI
97.2	El Nido/Merced Southwest	555
94	Dos Palos/Gustine/Los Banos	465
96	Atwater/Snelling/Winton	393
95	Ballico/Cressey/Delhi/	246
	Hilmar/Livingston	
97.1	Merced Central and	159
	North/Merced Southeast	155
97.3	Le Grand/Planada	58

## Modoc

MSSA ID	MSSA Name	CASHNI
100	Adin/Lookout/Newell	*
98	Alturas/Canby	*
99	Surprise Valley	*

#### Mono

MSSA ID	MSSA Name	CASHNI
103	Mammoth Lakes	8
102	Benton/Bridgeport/Chalfant/ Crowley Lake/Coleville/ Hammill Valley/June Lake/ Lee Vining/Paradise/Sunny Slopes/Topaz/Walker	*

#### Monterey

MSSA ID	MSSA Name	CASHNI
109.2	Salinas/Spreckels	814
107	Chualar/Gonzalez/Greenfield /Soledad	800
109.1	Aromas/Las Lomas/Pajaro/Prunedale	299
105	King City/San Lucas	275
108	Carmel Valley/Castroville/Marina/ Moss Landing/Ord	65
110	Carmel/Del Rey Oaks/ Monterey/Pacific Grove/ Sand City/Seaside	12
106	Bradley/San Ardo	*
104	Big Sur/Lucia	0

#### Napa **MSSA Name** CASHNI MSSA ID Napa Central 112.1 19 Napa Northeast/Rutherford/ 18 112.2 Yountville \* Calistoga 111.2 Angwin/Deer Park/St. \* 111.1 Helena \* American Canyon 112.3 \* 111.3 Berryessa

#### Nevada

MSSA ID	MSSA Name	CASHNI
	Grass Valley/Nevada	
113	City/Penn Valley/Rough and	28
	Ready/Wildwood	
114	North Bloomfield/	1 Л
	North San Juan/Truckee	14

#### Orange

MSSA ID	MSSA Name	CASHNI
116b	Santa Ana Central	533
116g	Santa Ana South	373
116	Anaheim Central	292
116c	Anaheim West	182
116r	Garden Grove	160
1101	North/Stanton	100
116i	Garden Grove	143
1101	South/Santa Ana West	145
116q	Anaheim East/City of Orange	107
тточ	North/Placentia Southwest	
	City of Orange South/	
116h	Santa Ana North/Tustin	97
	Foothills/Tustin West	
116f	Fullerton Central and South	85
	Huntington Beach	
116s	North/Seal Beach	71
	East/Westminster	

MSSA ID	MSSA Name	CASHNI
116p	Costa Mesa	61
116a	Buena Park/La Palma	53
116k	Brea West/Fullerton	29
TIOK	North/La Habra	29
116n	Anaheim Hills/City of Orange	23
11011	East/Villa Park	23
	Dana Point/San	
115.1	Clemente/San Juan	22
	Capistrano	
115.2a	Lake Forest East/Mission	13
113.20	Viejo Central and South	13
116m	Brea East/Placentia Central	11
110111	and North/Yorba Linda	**
115.2c	Aliso Viejo/Laguna	10
115.20	Hills/Laguna Niguel	10
115.2d	Laguna Beach/Laguna	10
113.20	Woods	10
116e	Cypress/Los	10
1100	Alamitos/Rossmoor	10
	Coto de Caza/Las Flores/	
115.2b	Mission Viejo Northwest/	6
113.25	Rancho Santa Margarita/	Ū
	Trabuco Canyon	
116j	Fountain Valley/Huntington	6
	Beach Central	
116u	Huntington Beach West/	*
1100	Seal Beach West	
1160	Irvine Central/Tustin East	*
116t	Huntington Beach South	*
	Foothill	
116v	Ranch/IrvineNortheast/Lake	*
1100	Forest West/Portola	
	Hills/Tustin East	
	Irvine South/Newport	
116d	Beach/Newport Coast/San	*
<u> </u>	Joaquin Hills	

Placer		
MSSA ID	MSSA Name	CASHNI
121.1	Roseville	40
119	Auburn/Newcastle/Lincoln/ Sheridan	30
117	Dollar Point/Kings Beach/ Sunnyside/Tahoe City/Tahoe Vista	13
118	Colfax/Meadow Vista	11
121.2	Rocklin/Granite Bay	9
120	Foresthill	*

# Plumas

MSSA ID	MSSA Name	CASHNI
123.1	Bucks Lake/Cromberg/East Quincy/Greenhorn/Keddie/L aporte/Little Grass Valley/Meadow Valley/Quincy/Sloat/Spring Garden	30
124	Beckwourth/Chilcoot/ Crocker Mountain/Delleker/ Iron Horse/Lake Davis/ Maybe/Portola/Valley View/ Vinton	6
122	Belden/Caribou/Crescent Mills/Genessee/Greenville/ Indian Falls/North Arm/ Storrie/Taylorsville/Tobin/ Twain	*
123.2	Blairsden/Clio/C-Road/Gold Mountain/Greagle/ Johnsville/Mohawk Meadows/Mohawk Vista/Plumas Eureka/Plumas Pines/Sierra Springs/Valley Ranch/White Hawk	*

MSSA ID	MSSA Name	CASHNI
	Bailey Creek/Canyondam/	
	Chester/Eastshore/	
	Foxwood/Hamilton Branch/	
125	Lake Almanor Peninsula/	*
	Lake Almanor Peninsula/	
	Lake Almanor West/	
	Prattville/ Warner Valley	

# Riverside

MSSA ID	MSSA Name	CASHNI
	Arabia/Coachella/Desert	
128	Beach/Flowing Wells/Indio	463
120	South/La Quinta East/	405
	Mecca/Oasis/Thermal	
	Cathedral City	
129.4	Southeast/Palm Desert	355
123.4	North/Palm Springs	555
	South/Rancho Mirage North	
132	East Hemet/Hemet/Valle	298
192	Vista	230
	Canyon Lake/Perris/Quail	
133.1	Valley/Romoland/Sun City/	297
	Winchester	
133.3	Glen Valley/Mead Valley	290
	Eastside/Fairmont Park/	
135a	Riverside	241
1994	Downtown/Rubidoux/Univer	271
	sity	
	Arlington/Corona East/Home	
135d	Gardens/La Sierra/Riverside	224
	Southwest	
126	Blythe	206
135b	Edgemont/Orange	189
1330	Crest/Woodcrest	103
134	Banning/Beaumont/Cabizon	183
104	/Calimesa/Cherry Valley	103

MSSA ID	MSSA Name	CASHNI
129.2	Bermuda Dunes North/Indio North	157
135c	Casablanca/Riverside Central	146
135g	Moreno Valley	138
131a	Lake Elsinore/Murrieta West/Sedco Hills/Wildomar	109
135e	Corona North/Glen Avon/Jurupa/Norco	92
133.2	Homeland/Lakeview/ San Jacinto	33
135f	Corona South/ El Cerrito/Temescal	29
131b	French Valley/Murrieta East/Temecula/Winchester	24
127	Chiriaco Summit/Desert Center/Eagle Mountain	23
129.1	Bermuda Dunes South/Indian Wells/La Quinta West/Palm Desert/Rancho Mirage Central and South	20
129.3	Agua Caliente/Palm Springs Central	15
131c	Temecula South	9
130	Idyllwild/Pine Cove	8

# Sacramento

MSSA ID	MSSA Name	CASHNI
	Capitol Park/Del Paso	
139j	Heights/Downtown/	432
129]	Gardenland/North	
	Sacramento	
139k	Freeport/Meadowview	338
	Florin/Fruitridge/Oak	
139f	Park/Parkway/South	330
	Sacramento	

MSSA ID	MSSA Name	CASHNI
139c	Antelope/Citrus	133
	Heights/Foothill Farms	
	East Sacramento/	
139g	La Riviera/Mather/Rancho	116
	Cordova/Rosemont	
139a	Elverta/Natomas/North	113
2004	Highlands/Rio Linda	
139h	Elk Grove/Laguna/Laguna	87
10011	West/Lakeside	
136	Clay/Galt/Herald/Wilton	71
139d	Arcade/Arden/Town and	66
1350	Country Village	00
137	Clarksburg/Hood/Isleton/	33
137	Locke/Walnut Grove	55
	Greenhaven/Land	
139i	Park/Midtown/Pocket/River	24
	side/Sutterville	
139b	Carmichael/Fair Oaks/Gold	15
1390	River	10
139	Vineyard	15
139m	Central South Elk Grove/	12
13911	Franklin	12
139e	Folsom/Orangevale	7
138	Rancho Murieta/	*
120	Sloughhouse	

# San Benito

MSSA ID	MSSA Name	CASHNI
140	Hollister/Paicines/Panoche/	155
140	San Juan Bautista	192

# San Bernardino

MSSA ID	MSSA Name	CASHNI
145.2	Adelanto/Phelan/Pinon Hills/Victorville Northwest	930
151g	Muscoy/San Bernardino Central	781

MSSA ID	MSSA Name	CASHNI
	Barstow/Daggett/Lenwood/	
149	Nebo Center/	646
	Oro Grande/Yermo	
151k	Highland/San Bernardino	609
IJIK	East	009
	Bloomington/Colton Central	
151f	and West/Fontana	447
	South/Rialto South	
151h	Fontana Central/Rialto	424
1911	Central	727
	Hesperia West/Mountain	
145.1a	View Acres/Victorville	391
	Central and South	
151c	Montclair/Ontario	337
	Northwest/Upland South	
	Joshua	
144.2	Tree/Landers/Morongo	200
	Valley/Rimrock/Yucca Valley	
145.1b	Apple Valley/Hesperia East	185
144.3	Cadiz/Twentynine Palms	165
151	Chino Northeast/Fontana	149
	Southwest/Ontario South	1-15
151b	Ontario Northeast/Rancho	82
1910	Cucamonga South	02
	Fontana North/Rancho	
151e	Cucamonga	76
	Northwest/Rialto Northeast	
	Colton Southeast/	
151i	Grand Terrace/	73
	Loma Linda/Redlands North	
	Chino Hills/Chino West	
151a	Central/Los Serranos/	57
	Sleepy Hollow	
	Big Bear	
146	Lake/Fawnskin/Moorridge/	50
L	Running Springs/Sugarloaf	

MSSA ID	MSSA Name	CASHNI
150	Baker/Harvard/	40
150	Newberry Springs	40
	Blue Jay/Crestline/Lake	
147	Arrowhead/Skyforest/	38
	Twin Peaks	
144.1	USMC Air-Ground Combat	22
144.1	Training Center	22
151;	Mentone/Redlands	22
151j	South/Yucaipa	22
142	Argus/Borosalvay/Trona	20
	Rancho Cucamonga	
151d	Northwest/San Antonio	13
	Heights/Upland North	
145.3	Lucerne Valley	*
148	Lytle Creek/Wrightwood	*
143	Big River/Needles	*

# San Diego

MSSA ID	MSSA Name	CASHNI
	Encanto/Lemon Grove	
	Northwest/Lincoln	
161g	Acres/National City	283
	East/Paradise Hills	
	Southwest	
	Castle Park/Chula Vista	
	Southwest/Imperial Beach	
161j	West/Nestor East/Palm	270
	City/San Ysidro/South San	
	Diego	
	Escondido Central and	
156e	South/San Marcos Central	247
	and East	
	Chula Vista Central and	
161k	Northwest/National City	237
	West	
161c	Downtown/Golden	233
TOTC	Hill/Logan Heights	200

MSSA ID	MSSA Name	CASHNI
161d	Chollas Creek/City Heights/East San Diego/North Park/Oak Park/South Park	211
156d	Oceanside East/San Marcos West/Vista	134
161h	El Cajon Central and South/Fletcher Hills	107
161	Lemon Grove South/Paradise Hills	89
161s	Cockatoo Grove/Eastlake Greens/Otay Mesa	87
161f	La Mesa/Rolando South	85
156a	Encinitas Central/Leucadia/Oceanside North and West/San Luis Rey/South Oceanside	73
159	Buckman Springs/Canyon City/Jacumba/Morena Village/Tecate	62
161i	Calavo Gardens/Casa de Oro/Cottonwood/Grossmon t/Homelands/Lemon Grove Central and North/Mount Helix/Rancho San Diego/Spring Valley	50
161u	Bostonia/Glenview/Granite Hills/Hillsdale/Johnstown/La keside/Riverview/Winter Gardens	38
161e	College Heights/Hillcrest Southeast/Kensington/Rolan do North/University Heights	32

MSSA ID	MSSA Name	CASHNI
	Bonsall/Camp	
160	Pendleton/Fallbrook/Live	31
100	Oak Park/Rainbow/San Luis	21
	Rey Heights/Winterwarm	
158.1	Ramona/Rock	20
150.1	Haven/Rosemont	30
156f	Escondido East/Hidden	19
1301	Meadows/Poway North	19
	Dulzura/Engineer	
157	Springs/Indian	18
	Springs/Jamacha/Jamul	
153.1	Pala/Pauma Valley	17
156b	Carlsbad East/Encinitas	17
1200	East/Oceanside East	1/
	Clairemont/Fiesta	
1610	Shores/Linda Vista/Mission	17
161a	Beach/Sorrento/University	17
	City	
	Bonita/Chula Vista	
	East/Eastlake/La	
161t	Presa/Lynwood Hills/Rancho	16
	del Rey/Sunnyside/Sunny	
	Vista	
153.2	Rincon/San Pasqual/Valley	13
155.2	Center	12
	Alpine/Blossom Valley/	
165	Crest/Descanso/Glen Oaks/	13
155	Harbison Canyon/Japatul/	13
	Palo Verde	
	Cardiff by the Sea/Eden	
	Gardens/Harmony Grove/La	
	Costa/Ocean Hills/Lomas	
156c	Santa Fe/Olivehain/Rancho	10
	Santa Fe/San Marcos	
	South/Solana Beach/Vista	
	South	

MSSA ID	MSSA Name	CASHNI
161m	Carlton Hills/El Cajon North/Eucalyptus Hills/Lake Murray/Loma Portal/San Carlos/Santee	10
161b	Bay Park/Five Points/ Hillcrest Northwest/ Mission Hills/ Mission Valley/Morena/Normal Heights/Old Town/Serra Mesa	9
161v	Mira Mesa/Scripps Miramar Ranch	9
1610	Allied Gardens/Del Cerro/Grantville/Miramar/Ti errasanta	8
161p	Carmel Valley/Del Dios/Escondido South/Fairbanks Ranch/Poway Southeast/Rancho Bernardo Southeast/Rancho Penasquitos	7
161n	Civic Center/Coronado/ Harbor Island/Imperial Beach East/Nestor West/Ocean Beach/Point Loma/Silver Strand	6
152	Borrego Springs/Cuyamaca/ Julian/Kentwood in the Pines/Laguna/Ocotillo Wells/Palomar/Pine Valley/Warner Springs	*
161q	Poway Central/Poway Grove/Rancho Bernardo Southwest/Sabre Springs	*
154	Barona/Moreno	*

MSSA ID	MSSA Name	CASHNI
158.2	Ballena/Four Corners/San	*
	Diego Country Estates	
161r	Crown Point/Del Mar/La	*
	Jolla/Pacific Beach	-

#### San Francisco

MSSA ID	MSSA Name	CASHNI
162f	Bayview/Candlestick/	
	Hunters Point/Portola/	96
	Visitacion Valley	
	Chinatown/Civic Center/	
162a	Inner Mission/North Beach/	41
1020	South of Market/Tenderloin/	71
	Western Addition	
162c	Bernal Heights/Mission	16
1020	District/Potrero Hill	10
	Excelsior/Glen Park/	
	Ingleside/Lake Merced/	
162d	Merced Heights/Ocean	15
1020	Beach South/Park	15
	Merced/Saint Francis	
	Wood/Westwood Park	
	Buena Vista/Castro/Eureka	
162g	Valley/Forest Hill/Haight-	*
1028	Ashbury/Noe Valley/West of	
	Twin Peaks	
	Laurel Heights/Ocean Beach	
162h	North/Richmond/Sutro	*
	Heights	
	Cow Hollow/Financial	
162b	District/Marina/Nob	*
	Hill/Pacific Heights/Russian	
	Hill/Seacliff	
162e	Golden Gate Park/Parkside/	*
-020	Sunset/West Portal	

# San Joaquin

MSSA ID	MSSA Name	CASHNI
169b	French Camp/Stockton South/Stockton Southeast	689
169a	Stockton North Central/Stockton Northeast	259
167	Lockeford/North Woodbridge	127
169c	Stockton Northwest/Stockton West	115
166	Lodi	102
164.2	Banta/Escalon/Ripon/Vernali s	69
163	Тгасу	58
164.1	Lathrop/Manteca	58
168	South Woodbridge/Thornton	28
165	Farmington/Linden	*

# San Luis Obispo

MSSA ID	MSSA Name	CASHNI
173	El Paso de Robles/Lake Nacimiento/San Miguel/Shandon	147
171	Arroyo Grande/Nipomo/Oceano/Pis mo Beach	123
172	San Luis Obispo	38
174	Baywood/Cambria/Cayucos/ Morro Bay/Los Osos	17
170	Atascadero/Templeton	8

# San Mateo

MSSA ID	MSSA Name	CASHNI
	East Menlo Park/East Palo	
176b	Alto/North Fair	155
	Oaks/Redwood City East	
	El Granada/Half Moon	
175.1	Bay/Miramar/Montara/Mos	20
1/5.1	s Beach/Princeton by the	38
	Sea/Skyline	
176f	Foster City/Redwood	21
1701	Shores/San Mateo East	21
	Brisbane/Burlingame	
176a	Northeast/Colma/Daly City	16
1700	East/Millbrae East/San	10
	Bruno/South San Francisco	
	Broadmoor Village/Daly City	
176d	West/San Bruno Northwest/	16
	Serramonte/Westborough	
	Atherton/Lindenwood/Menl	
	o Oaks/Menlo	
	Park/Redwood City	
176c	Central/Sharon	15
	Heights/West Menlo	
	Park/Woodside/Woodside	
	Hills	
	Burlingame Hills/Burlingame	
	Southwest/Hillsborough/Hill	
176e	sdale/Millbrae West/San	*
	Bruno Central/San Mateo	
	West	
	La Honda/Loma Mar/	
175.2	Pescadero/San Gregorio/	*
	Sky Londa	
	Pacifica/Rockaway	
175.3	Beach/San Pedro	*
	Terrace/Sharp Park/Vallemar	

MSSA ID	MSSA Name	CASHNI
176g	Belmont/Devonshire/Emeral	
	d Lake/Farm Hills/Palomar	*
	Park/San Carlos West/The	
	Highlands	

## Santa Barbara

MSSA ID	MSSA Name	CASHNI
180.1	Orcutt/Santa Maria	895
179	Lompoc/Mission	321
175	Hills/Vandenberg	521
180.2	Guadalupe	102
181a	Goleta South/Isla	24
1014	Vista/Santa Barbara South	24
	Carpinteria/New	
177	Cuyama/Summerland/Toro	11
	Canyon	
	Goleta North/Mission	
181b	Canyon/Montecito/Riviera/S	8
	anta Barbara North	
178.1	Buellton/Los Olivos/Santa	*
1/0.1	Ynez/Solvang	
178.2	Los Alamos	*

## Santa Clara

MSSA ID	MSSA Name	CASHNI
182	Gilroy/Morgan	225
102	Hill/Rucker/San Martin	223
183e	Alum Rock South/San Jose	190
1036	East	190
183h	San Jose Southeast	147
183j	San Jose Northwest	86
183d	Downtown San Jose	79
183b	Berryessa/East San	25
1020	Jose/Milpitas East	23
	Alviso/Palo Alto	
1831	Bayshore/Santa Clara	20
	Northwest/Sunnyvale North	

MSSA ID	MSSA Name	CASHNI
183g	Cambrian Village East/San Jose South Central	14
183k	Evergreen/San Jose East Central	14
1830	Milpitas West/Santa Clara Northeast	12
183n	Santa Clara South and West	11
183i	New Almaden/San Jose Southwest	9
183m	Cambrian Village West/Campbell South/Los Gatos/Monte Sereno/San Tomas	8
183c	Sunnyvale South	7
183a	Los Altos/Los Altos Hills/Palo Alto Central/Stanford	*
183f	Cupertino/Rancho Rinconada/San Jose West/Saratoga	*

## Santa Cruz

MSSA ID	MSSA Name	CASHNI
184	Freedom/Watsonville	201
185.5	Amesti/Corralitos/Day Valley/Interlaken/Pajaro Dunes	53
185.1	Aptos/Capitola/Live Oak/Rio del Mar/Santa Cruz	10
185.3	Ben Lomond/Felton/Scotts Valley	*
185.2	Davenport	*
185.4	Boulder Creek	*

#### Shasta MSSA U

MSSA ID	MSSA Name	CASHNI
186	Anderson/Cottonwood/Fren ch Gulch/Happy Valley/Igo/Ono/Platina/Shas ta	129
189.2	Redding	102
189.3	Bella Vista/City of Shasta Lake	86
190	Burney/Cassel/Fall River Mills/Hat Creek/McArthur	47
187	Castella/Lakehead/OÆBrien	13
188.2	Manton/Millville/Shingletow n/Viola	6
188.1	Big Bend/Montgomery Creek/Oak Run/ Round Mountain	*
189.1	Palo Cedro	*

# Sierra

MSSA ID	MSSA Name	CASHNI
	Alleghany/Calpine/	
191	Downieville/Goodyear Bar/	*
	Sattley/Sierra City/Sierraville	

# Siskiyou

MSSA ID	MSSA Name	CASHNI
195	Gazelle/Grenada/Hilt/	72
155	Hornbrook/Yreka	12
197	Carrick/Edgewood/Mount	23
197	Shasta/Weed	23
193	Нарру Сатр	7
194	Etna/Fort Jones/Greenview	*
198	Dunsmuir	*
196	Tulelake	0
199	McCloud/Tennant	0
200	Dorris/Macdoel/Mount	0
200	Hebron	U

# Solano

MSSA ID	MSSA Name	CASHNI
204	Vallejo	160
202b	Fairfield	138
201	Dixon	32
202a	Vacaville	25
203.1	Benicia/Collinsville/ Suisun City	8
203.2	Rio Vista	*

# Sonoma

MSSA ID	MSSA Name	CASHNI
210.1	Santa Rosa	115
209.1	Petaluma	25
205.1	Geyserville/Healdsburg	13
208	Boyes Hot Springs/Glen Ellen/Kenwood/Sonoma/ Vineburg	9
210.2	Bodega/Sebastopol	7
206	Cloverdale	6
209.2	Two Rock/Valley Ford	6
205.2	Windsor	*
207	Forestville/Fort Ross/ Guerneville/Jenner/ Monte Rio/Occidental/Sea Ranch	*

## Stanislaus

MSSA ID	MSSA Name	CASHNI
215c	Ceres/Modesto South Central	479
214	Hughson	239
211	Oakdale/Riverbank	156
213	Crows Landing/Empire/Grayson/ Newman/Patterson/Westley	151
212.1	Denair/Turlock	114
212.2	Keyes	113
212.3	Salida	79
215a	Modesto West	73
215b	Modesto East	68

#### Sutter

MSSA ID	MSSA Name	CASHNI
321	Meridian/Robbins/Yuba City	321
21	Live Oak	21
2	Nicolaus/Pleasant Grove	*

## Tehama

MSSA ID	MSSA Name	CASHNI
222	Corning/Los Molinos/Tehama/Vina	200
221	Gerber/Los Flores/ Proberta/Red Bluff	183
219	Paskenta/Rancho Tehama	12
220	Dairyville/Manton/Mineral/ Paynes Creek	6

# Trinity

MSSA ID	MSSA Name	CASHNI
224	Douglas	
	City/Lewiston/Trinity	17
	Center/Weaverville	
225	Forest Glen/Hayfork/	*
	Hyampom/Peanut	
223	Junction City/Salyer	*
226	Kettenpom/Mad	0
	River/Ruth/Xenia	0

# Tulare

MSSA ID	MSSA Name	CASHNI
	Alpaugh/Earlimart/Pixley/	
231	Porterville/Rich Grove/	1943
	Terra Bella	
230	Tipton/Tulare/Woodville	840
228.2	Exeter/Lemon	492
	Cove/Lindsay/Strathmore	
233	Farmersville/Goshen/Visalia	335
228.1	Ivanhoe/Woodlake	248
227.1	Dinuba	129
227.2	Cutler-Orosi	100
232	Springville	20
229	Three Rivers	*

# Tuolumne

MSSA ID	MSSA Name	CASHNI
	East Sonora/Mi-Wuk Village/	
236	Soulsbyville/Tuolumne	28
	City/Twain Harte	
234.2	Columbia/Jamestown/Sonora	10
235	Big Oak Flat/Groveland	*
234.1	Chinese Camp	0

# Ventura

MSSA ID	MSSA Name	CASHNI
241b	Oxnard North Central	541
237	Fillmore/Los Padres National	
	Forest/Piru/Santa Paula/	228
	Saticoy	
241a	Oxnard East/Oxnard	
	West/Oxnard South	171
	Central/Port Hueneme	
241c	Ventura	41
238	Meiners Oaks/Oak View/Ojai	36
239	Camarillo/Moorpark	18
240b	Thousand Oaks Central and	10
	West	
240c	Simi Valley West/Thousand	10
	Oaks East	10
240a	Simi Valley East	9

# Yolo

MSSA ID	MSSA Name	CASHNI
246.1	Woodland	50
245	Bryte/Broderick/Clarksburg/	41
	Riverview/West Sacramento	
242	Winters	24
243	Esparto/Rumsey	20
246.2	Knights Landing	14
244	Davis	7

# Yuba

MSSA ID	MSSA Name	CASHNI
249	Marysville	371
248	Wheatland	*
247	Browns Valley/Brownsville/	*
	Dobbins/Oregon House	-

\*CASHNI score between 1 and 5.

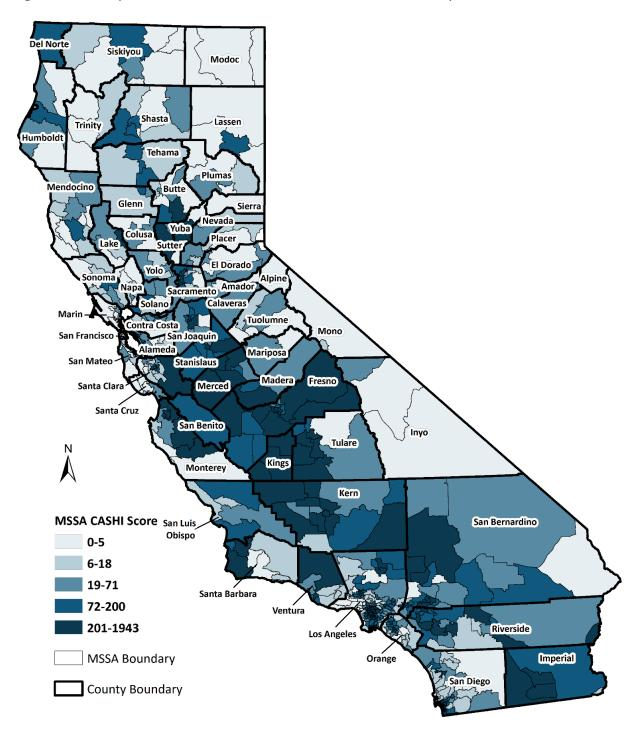
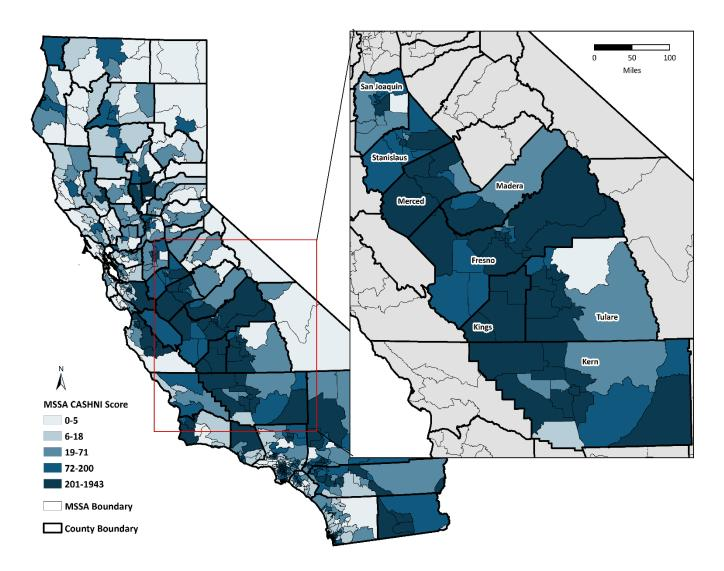


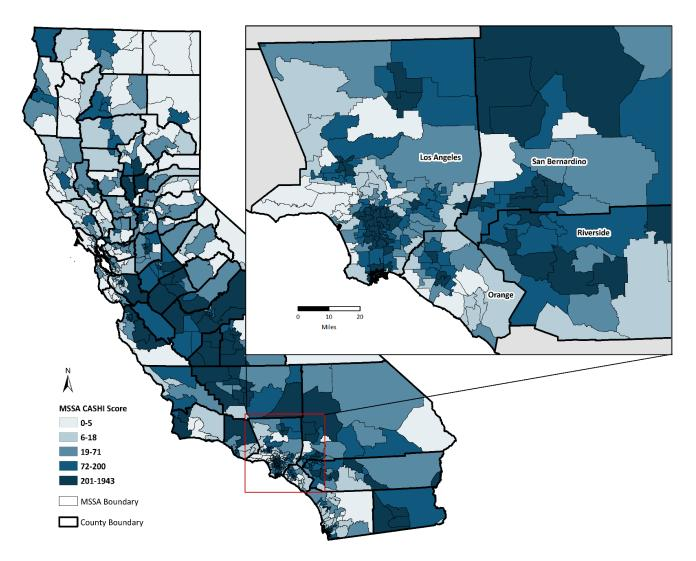
Figure 1. Map of 2018 California CASHNI Scores, by MSSA

Figure 2. Map of 2018 California CASHNI Scores, by MSSA – San Joaquin Valley Detail



Note: The San Joaquin Valley region consists of the following counties: Fresno, Kern, Kings, Madera, Merced, San Joaquin, Stanislaus and Tulare.

Figure 3. Map of 2018 California CASHNI Scores, by MSSA – Los Angeles County Area Detail



Note: Los Angeles County has 99 MSSAs, the highest number of MSSA among California counties

# **References and Technical Notes**

- <sup>1</sup> Selected examples of programs and initiatives are as follows: California Department of Public Health, Maternal, Child and Adolescent Health Division, Adolescent Health Programs https://www.cdph.ca.gov/Adolescent-Health; California Department of Health Care Services, Family PACT Program; California Department of Education, California Healthy Youth Act.
- <sup>2</sup> Maternal, Child, and Adolescent Health Division. Adolescent births in California, 2000-2018. 2021. Accessed November 19, 2021 https://www.cdph.ca.gov/Programs/CFH/DMCAH/surveillance/CDPH%20Document%20Librar y/Adolescents/Adolescent-Births-in-CA-2018.pdf
- <sup>3</sup> World Health Organization. Defining sexual health: Report of a technical consultation on sexual health 28–31 January 2002, Geneva. 2006. Accessed November 19, 2021 https://www.who.int/reproductivehealth/publications/sexual\_health/defining\_sexual\_health .pdf
- <sup>4</sup> Centers for Disease Control and Prevention. Social determinants and eliminating disparities in teen pregnancy. Published August 31, 2021. Accessed December 10, 2021. https://www.cdc.gov/teenpregnancy/about/social-determinants-disparities-teenpregnancy.htm.
- <sup>5</sup> Centers for Disease Control and Prevention. Racism and health. Published November 24, 2021. Accessed December 10, 2021. https://www.cdc.gov/healthequity/racismdisparities/index.html
- <sup>6</sup> Bailey ZD, Feldman JM, Bassett MT. How structural racism works racist policies as a root cause of U.S. racial health inequities. Malina D, ed. New England Journal of Medicine. 2021;384(8):768-773. doi:10.1056/nejmms2025396
- <sup>7</sup> University of Wisconsin Population Health Institute. Explore health rankings: County health rankings model. County Health Rankings & Roadmaps. Accessed December 10, 2021. https://www.countyhealthrankings.org/explore-health-rankings/measures-datasources/county-health-rankings-model
- <sup>8</sup> Khosrovian H. Agenda item 16: Medical Service Study Areas (MSSA) guidelines project. California Department of Health Care Access and Information. June 2020. Accessed November 10, 2021 https://hcai.ca.gov/wp-content/uploads/2020/10/Agenda-Item-16-Medical-Services-Study-Area-MSSA-Guidelines-Project-ADA-Accessible.pdf
- <sup>9</sup> Selection of indicators was limited to available data. Although CDPH/MCAH understands adolescent sexual health is larger than pregnancy prevention, there are currently no data on California adolescents reflective of the holistic sexual health model on an MSSA level (e.g., relationship information, pregnancy intentions among others).
- <sup>10</sup> Health Resources and Services Administration. Maternal and Child Health Bureau. Published September 12, 2020. Accessed December 10, 2021. https://mchb.tvisdata.hrsa.gov/uploadedfiles/StateSubmittedFiles/2021/CA/CA\_TitleV\_Print Version\_FY21.pdf

- <sup>11</sup> The number of adolescent births in an MSSA was determined by geocoding birthing parents' addresses from the Birth Statistical Master File (California Department of Public Health, Center for Health Statistics and Informatics) using a 3-step process. 1) Raw address data were submitted to ESRI ArcGIS software for round one of geocoding; 2) Unmatched addresses from Step 1 were re-geocoded and cleaned; 3) Unmatched addresses in each of the California counties that comprise one MSSA (Alpine, Calaveras, Del Norte, San Benito and Sierra) were assigned to the county's corresponding MSSA. This process resulted in 97% of the 55,761 adolescent births in 2016-2018 being successfully geocoded.
- <sup>12</sup> Maternal and Infant Health Assessment (MIHA) data snapshot, California by maternal age, 2013-2015. 2018. Approximately 6 in 10 adolescent births were mistimed or unwanted in California according to the MIHA survey; however, data by MSSA-level are not available. Accessed November 19, 2021

https://www.cdph.ca.gov/Programs/CFH/DMCAH/MIHA/CDPH%20Document%20Library/201 32015/ Snapshot\_ByMaternalAge\_2013-2015.pdf

- <sup>13</sup> The adolescent birth rate (ABR) is the number of live births to females aged 15-19 divided by the female population aged 15-19, multiplied by 1,000. The MSSA-level ABR was calculated as follows: 1) The number of live births among females aged 15-19 (numerator), by MSSA, was derived from the aggregated geocoded 2016-2018 birth data; 2) The population of females aged 15-19, by MSSA, (denominator) was calculated by aggregating available 2010 census-tract race/ethnicity data and calculating the corresponding proportional distribution by county, which was then applied to the aggregated California Department of Finance 2016-2018 county-level population data. Data sources: 2010 Census data, U.S. Census Bureau, Report P-3: State and County Population Projections by Race/Ethnicity, Detailed Age, and Gender, 2010-2060, California Department of Finance, March 2020.
- <sup>14</sup> Centers for Disease Control and Prevention. Preventing pregnancies in younger teens. April 2014. Accessed November 10, 2021. https://www.cdc.gov/vitalsigns/pdf/2014-04vitalsigns.pdf
- <sup>15</sup> This indicator was calculated by subtracting the date of the previous live birth from the conception date of the most recent live birth (both computed in months).
- <sup>16</sup> Conde-Agudelo A, Rosas-Bermúdez A, Kafury-Goeta AC. Birth spacing and risk of adverse perinatal outcomes. JAMA. 2006;295(15):1809. doi:10.1001/jama.295.15.1809
- <sup>17</sup> Chabot MJ, Sun S, Alexander I, Damesyn M. Trends in interpregnancy interval and preterm births in California: Comparison between adolescents and adults. Paper presented at American Public Health Association Conference; November 1, 2016; Denver, CO. https://apha.confex.com/apha/144am/meetingapp.cgi/Paper/353274
- <sup>18</sup> Cone JN, Hendrick CE, Owotomo O, Al-Hamoodah L, Maslowsky J. Socioeconomic well-being in early adulthood among repeat versus one-time teenage mothers. Youth & Society. 2019;53(7):1090-1110. doi:10.1177/0044118x19892455

- <sup>19</sup> The combined gonorrhea and chlamydia rate (GIR-CT) is the number of reported gonorrhea and chlamydia cases to youth aged 15 19 divided by the youth population aged 15-19, multiplied by 100,000. Incidence and population data were aggregated (2014-2016) to produce stable rates. Due to impacts of the COVID-19 pandemic, more recent local data (2016-2018) are not available. Counts of Gonorrhea and Chlamydia were geocoded and provided by the California Department of Public Health, STD Control Branch. Youth population size was calculated as follows: 1) The population of youth aged 15-19, by MSSA, was calculated by aggregating available 2010 census-tract level race/ethnicity data and calculating the corresponding proportional distribution by county, which was then applied to the aggregated California Department of Finance 2014-2016 county-level population data. Data sources: 2010 Census data, U.S. Census Bureau, Report P-3: State and County Population Projections by Race/Ethnicity, Detailed Age, and Gender, 2010-2060, California Department of Finance, March 2020.
- <sup>20</sup> California Department of Public Health, Sexually Transmitted Diseases (STD) Control Branch. STD Data. https://www.cdph.ca.gov/Programs/CID/DCDC/Pages/STD-Data.aspx. Accessed December 13, 2021.
- <sup>21</sup> Percentage of youth living in areas of concentrated poverty (PYP) is estimated using the percentage of people aged 10-24 living in a census tract where 20% or more of the total population is under the federal poverty threshold, defined by the Census Bureau as "areas of concentrated poverty." Data from U.S. Census Bureau; 2018 American Community Survey 5-year estimates; using American FactFinder (American FactFinder has been decommissioned and is no longer available). Data are now available at at https://data.census.gov/cedsci/
- <sup>22</sup> The methodology to calculate racial isolation (RIS) is adapted from The Furman Center for Real Estate and Urban Policy. The changing racial and ethnic makeup of New York City neighborhoods. 2011. The census tracts were defined as racially isolated if greater than 50% of the population was African American, Hispanic or American Indian/Native American and less than 20% of the population was White. The percentage of youth living in racially isolated areas of African Americans, Hispanics and American Indians/Native Americans is the number of people aged 10-24 living in racially isolated census tracts aggregated across MSSA geographic level. Data from U.S. Census Bureau; 2018 American Community Survey 5-year estimates using American FactFinder (American FactFinder has been decommissioned and is no longer available). Data are now available at https://data.census.gov/cedsci/
- <sup>23</sup> White K, Borrell LN. Racial/ethnic residential segregation: Framing the context of health risk and health disparities. March 2011.
- <sup>24</sup> Williams, D R, & Collins, C. Racial residential segregation: A fundamental cause of racial disparities in health. Public health Rep. 2001 Sep-Oct;116(5):404-16. doi: 10.1093/phr/116.5.404

- <sup>25</sup> Percentage of individuals aged 18-24 in an MSSA that did not have a high school diploma or the equivalent (PWD) was revised in 2014 from the 2012 and 2013 CASHNI indicator high school dropout rate (HDO). The HDO included a countywide high school dropout rate. The MSSA-level indicator was more closely correlated with the other indicators included in the CAHSNI than the county-level data and thus was considered to be a more accurate reflection of need in the MSSA. Data from U.S. Census Bureau 2018 American Community Survey 5-year estimates using American FactFinder (American FactFinder has been decommissioned and is no longer available). Data are now available at https://data.census.gov/cedsci/
- <sup>26</sup> High school graduation facts: Ending the dropout crisis. America's Promise. Accessed December 15, 2021.
  - https://www.americaspromise.org/high-school-graduation-facts-ending-dropout-crisis
- <sup>27</sup> California Health and Human Services. Medical Service Study Areas 2010. Accessed November 19, 2021. https://data.chhs.ca.gov/dataset/medical-service-study-areas-20101
- <sup>28</sup> Beatty K, Heffernan M, Hale N, Meit M. Funding and service delivery in rural and Urban Local US Health Departments in 2010 and 2016. American Journal of Public Health. 2020;110(9):1293-1299. doi:10.2105/ajph.2020.305757
- <sup>29</sup> Erwin PC, Braund WE. A public health lens on Rural Health. American Journal of Public Health. 2020;110(9):1275-1276. doi:10.2105/ajph.2020.305863
- <sup>30</sup> Hardin HK, Alchami H, Lee D, Jones MS. Unmet health need and perceived barriers to health care among adolescents living in a rural area. Children's Health Care. 2020;50(1):108-123. doi:10.1080/02739615.2020.1833333
- <sup>31</sup> Z-scores are calculated for each indicator separately based on the mean and standard deviation across all 542 MSSAs. MSSAs with 0 births (n = 3) and/or 0 reported cases of gonorrhea (n = 108) were assigned a value of 0. The Z-scores greater than 3 were truncated to a value of 3 before summing the six indicators of community disparity.
- <sup>32</sup> Summed z-scores were sorted by MSSA and assigned a value based on their relative distribution. MSSAs in the bottom 0 39% of the distribution were ranked as lowest risk with a value of 1; MSSAs 40 59% = 2; MSSAs 60-79% = 3; MSSAs 80-89% = 4; and MSSAs >90% were ranked highest with a value of 5. Conceptualizing this is akin to saying that MSSAs exposed to the most harm require 5 times greater investment to achieve equity than those exposed to the least harm. Similarly, by multiplying harm by 3 for rural and frontier MSSAs, we are acknowledging that, irrespective of total harm, the cost of providing services in rural MSSAs is at least three times as much as the cost of delivering services in urban MSSAs.
- <sup>33</sup> Childbearing among very young adolescents poses unique risks both to mother and child. To account for the greater needs of those younger relative to older adolescents, the NLB was weighted accordingly: multiplied by 3 for aged under 15; multiplied by 1.5 for aged 15-17; and multiplied by 0.5 for aged 18-19.
- <sup>34</sup> CASHNI scores between 1 and 5 are noted with an asterisk to prevent constructive identification of births.